### MUZUNGU!



encounters and countenances
PETER LINDLEIN

# 00°28'12" N 30°05'01" E UGANDA

RWIMI / WEST UGANDA 18.05.2013

muzungu



peter lindlein

# peter lindlein

## muzungu!

encounters and countenances



#### muzungu

originally defined someone who is ever moving around wanting to see everything. Literally translated it means "someone with white skin" or "white skin". It is now commonly used in most Bantu languages of East, Central and Southern Africa, to describe all white people.

Wikipedia

A white man is a strange spectacle, like a newcomer from another planet, at which you can stare curiously without end.

Ryszard Kapuscinski - Heban (Ebony), 1998

The photos in this book are no portraits in the classical sense, but encounters. They would be street-photography-portraits, if there were more streets in these mostly rural areas. They show how the people, and especially the children, observed the 'Muzungu', who was coming to their remote village, and his camera, both rather new to them. Thus, the setting of these photographs resembles the scene the early photographers encountered when they were walking around in their home region looking for their photo subjects. As then, the photographer was and is returning a look, when he is taking a photograph, capturing their countenances.

Peter Lindlein



Child and Children

People in the Rural Life

Portraits in the Cycle of Life

Muzungu!

The Group

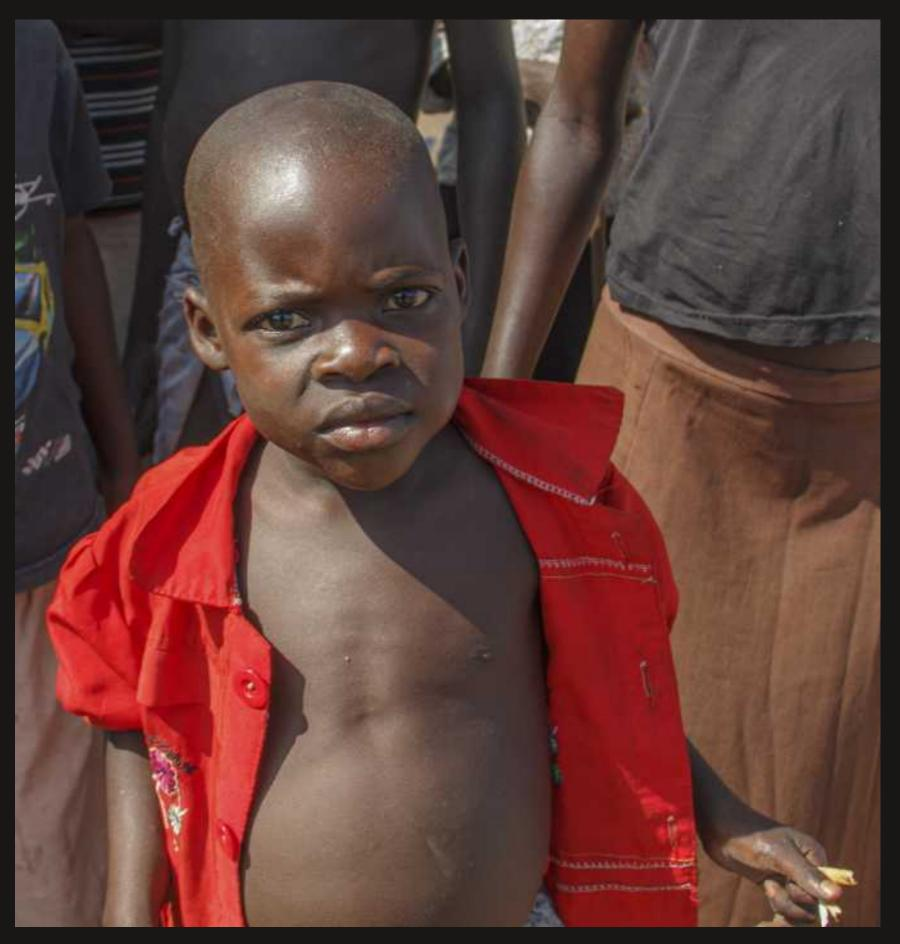
Proessions and Tradesmen

People on Wheels


Messages to the Photographer

# 01°47'45" N 31°19'14" E U G A N D A

WAKI / LAKE ALBERT 25.06.2013



**Child and Children** 

































## 01°21'38" N 34°40'19" E UGANDA CHESOWERI/MOUNT ELGON 30.06.2013



## **People in the Rural Life**















School





















## 01°19'47" N 34°21'16" E UGANDA

ROAD TO MBALE/MOUNT ELGON 30.06.2013




**Portraits in the Cycle of Life** 

































## 01°47'45" N 31°19'14" E U G A N D A

WAKI / LAKE ALBERT 25.06.2013




Muzungu!































## 01°46'49" N 31°12'33" E UGANDA WAKI/WEST UGANDA

25.06.2013




## **The Group**




























## 01°01'05" N 33°57'29" E UGANDA MBALE-TERINYI ROAD 01.07.2013



## **Professions and Tradesmen**








The Sawyers






Garbage Sorter




The Musician



The Officer



The President



















## 00°56'15" N 33°43'44" E UGANDA TERINYI-NAKUTUMBA ROAD 01.07.2013



## People on Wheels





























**Messages to the Photographer** 











Colour Your World III







## West and East U G A N D A 15.05.2013 02.07.2013 PETER LINDLEIN

© Peter Lindlein www.Lindlein.com 2022

