KOLMANNSKUPPE



PETER LINDLEIN




































































































































































26° 42′ 5.735″ S 15° 13′ 55.632″ E

All photos were taken at Kolmanskuppe near Lüderitz in Namibia in 2016

© Peter Lindlein email: Peter@Lindlein.com